How to plan your iourney

- I. Check your starting and destination station, plus any connections, using the symbols shown in 'How to use this map'. Also see the Station Index overleaf for detailed station access and interchange information.
- 2. Check your return journey as this may require a different route or use an alternative station entrance.
- 3. Check you can manage the step and gap from the platform to the train.
- 4. Plan your journey and check your travel including lift availability and any planned engineering works: - Using the TfL Go app
- By visiting tfl.gov.uk/plan-a-journey or tfl.gov.uk/status-updates
- By calling our 24 hour travel information number 0343 222 1234* (Network charges may apply. See tfl.gov.uk/terms for details).

Staff help may not be available at Thameslink stations at all times. Please call their helpline on 0800 058 2844 or email assistedtravel@thameslinkrail way.com to ensure that arrangements are in place to help you.

Printed versions of this map are updated in May and December. The online version of this map is updated throughout the year when changes occur.

How to use this map

This map highlights stations where you can get between the platform and street step-free, or change between lines step-free. Stations where this is not possible are shown in light grey.

Step-free stations are marked with a coloured symbol and a letter showing the size of the step and gap between the platform and the train.

The step between the platform and the train is shown by the following symbols:

- 0 50mm (0 2 inches)
- 51 120mm (2 4.7 inches)
- Over 120mm (4.7 inches)

The gap between the platform and the train is shown by the following letters:

- A 0 85mm (0 3.3 inches)
- B 86 180mm (3.3 7 inches)
- C Over 180mm (7 inches)

At stations marked with these symbols you can change between lines step-free (sometimes only in one direction). You may need to request boarding ramp assistance to board or get off the train. You will not be able to get in or out of the station without using stairs and/or escalators.

Station example: Baker Street You can change step-free between the Jubilee and

→ Bakerloo lines, but not between these lines and the Metropolitan, Circle and Hammersmith & City lines.

At these stations you can change onto National Rail (sometimes only in one direction).

Station Name!

At stations marked with a blue box and exclamation mark please arrive at the correct entrance for your direction of travel. See the Station Index overleaf and Key to symbols on the map for more detail.

Examples

These stations have the smallest step and gap and are suitable for most customers including wheelchair users. Mini ramps are available on some platforms at these stations to bridge the small remaining

step/gap. See the next section

for detail.

A B G

These stations have varying levels of steps and gaps and may be suitable for customers with mobility impairments, those with luggage and buggies, and some wheelchair users.

This map shows the largest step and gap at each station. The Station Index overleaf shows the average step and gap for all stations which do not have level access. At some of these stations, level access may only be available at some parts of the platform look out for signs showing the accessible boarding point.



Boarding ramps

Boarding ramps

the map by R.

Mini ramps

At some London Underground step-free stations a mini ramp is available to bridge the small remaining step/gap between the platform and the train on step-free to train platforms. Stations with mini ramps are shown on the map by M. See the Station Index for more detail.

At some London Underground, London Overground and **Elizabeth line stations access** to the train is by boarding ramp. Boarding ramps are shown on

If you plan to travel on London Overground or Elizabeth line services and require a boarding ramp, staff are available to help you with your journey you can pre-book this assistance by calling 0343 222 1234*.

If you plan to use boarding ramps or mini ramps on London Underground services, you do not need to book this in advance. Please speak to a member of staff to request ramp assistance before you start your journey.

Staff will:

 Use a boarding ramp or mini ramp to help you board the train. Arrange for you to be met at your interchange or destination station(s) by a member of staff with a boarding ramp or mini ramp to help you get off the train. If you want to use a boarding ramp or mini ramp while you are on your journey speak to a member of staff or request ramp assistance by pressing the 'information' button on a Help Point. Help points are located in station entrances and on most platforms.

Please allow time for staff to use a boarding or mini ramp. If platforms and trains are busy, it may take a while before there is space to get on the train.

Boarding ramps and mini ramps can take a maximum of 300kg (approx. 47 stone). This includes your weight, the weight of your wheelchair and the weight of anyone assisting you.

Example step-free journey: Woodside Park to **Green Park**

Find (Woodside Park!) on the map. The blue box and the ! symbol mean you need to use a specific station entrance for your direction of travel. As detailed in the Station Index - to travel southbound, you need to use the Woodside Park entrance.

All three stations on this route, Woodside Park, Euston and Green Park are step-free.

You may wish to request staff mini ramp assistance to help you get on and get off the train at Woodside Park and Green Park stations. Stations with mini ramps are shown as M. Please speak to a member of staff before you start your journey and they will arrange mini ramp assistance for you.

This journey involves a step-free interchange at Euston - shown by this symbol 🔘.

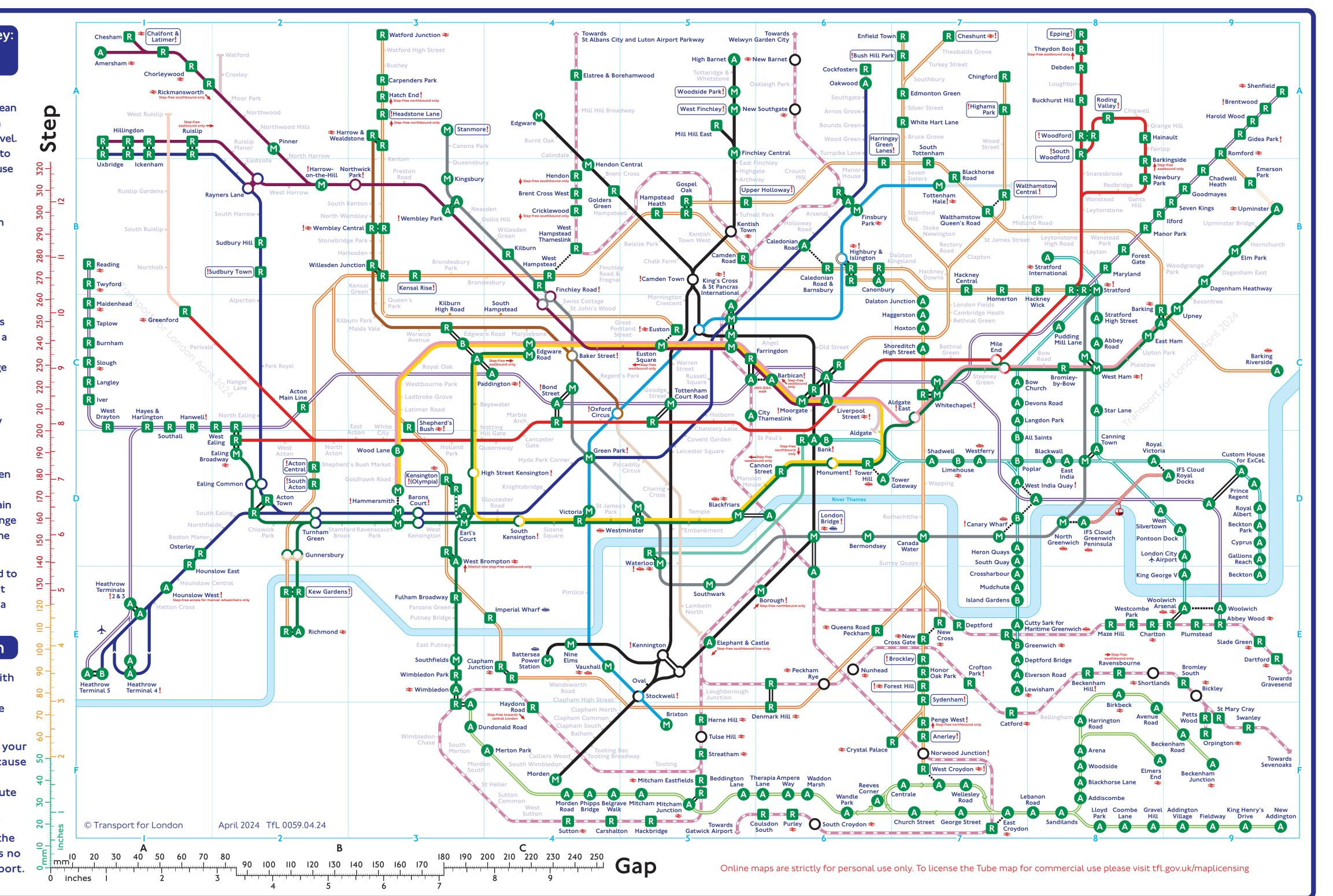
From Woodside Park M take the Northern line southbound (Morden via Bank branch) to Euston M. At Euston use the step-free to train interchange on platform 6 to change between the Northern line and the Victoria line.

Take the Victoria line southbound to Green Park M. Get off the train at Green Park and exit the station via


Further information

If you experience problems with your planned route contact a member of station staff or use a Help Point.

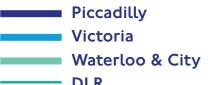
If you are unable to complete your planned step-free journey because a lift is out of service, we will help you find an accessible route to your destination, including booking you a complimentary accessible taxi to a station in the Greater London area if there is no suitable route by public transport.



Key to lines



Metropolitan Northern



DLR Elizabeth line London Overground

London Trams IFS Cloud Cable Car Thameslink

Open at weekends and on

some public holidays

Key to symbols

District

Step between platform and train 0 - 50mm (0 - 2 inches) 51 - 120mm (2 - 4.7 inches) Over I20mm (4.7 inches)

Gap between platform and train 0 - 85mm (0 - 3.3 inches)

86 - 180mm (3.3 - 7 inches) Over 180mm (7 inches)

Internal interchange Under a 10 minute walk between stations

Platforms with level access poarding points. Step/gap measurements at these stations are when boarding train at these points only

> Access from platform to train by boarding ramp

Indicates a mini ramp may be available on the step-free to See Station Index for detail.

Access via lift(s). Limited capacity (8 - 12 persons) indicated by 'small' Please note that lifts may not be managed by Transport for London.

Some step-free connections with National Rail services. Please check with National Rail Enquiries (03457 48 49 50) for information Main bus interchange

IFS Cloud Cable Car Accessible River services

River services interchange

Taxi rank (some taxi ranks may not be fully accessible) (5) Car park with number of blue

> badge bays indicated in brackets Accessible toilet on site or nearby

For more information please check the station index on the back of this guide

Station Index

C8 Abbey Road ⊕ 🗎 wc 🛕 E9 Abbey Wood ₹ WC

Elizabeth line and Thameslink \mathbb{R} . D2 Acton Central R

Step-free platform interchange requires a 50m journey via street. Use the East Churchfield Road entrance for westbound platform Use the Churchfield Road entrance for eastbound platform.

C2 Acton Main Line (small) WC R

D2 Acton Town wc R F9 Addington Village 4 tá A

F8 Addiscombe 4 6 A C7 Aldgate East

You can change between the District line westbound and the Hammersmith & City line westbound \mathbb{R} . You can change between the District line eastbound and the Hammersmith & City line eastbound (A).

D7 All Saints 🛈 B Al Amersham 🕮 🍪 🛭 📚 🛕 Chiltern Railways trains require boarding ramps

F6 Ampere Way 44 A

F7 Anerley R Step-free platform interchange requires a 220m journey via street. Use the Ridsdale Road entrance for northbound platform. Use the Anerley Station Road entrance for southbound platform.

Ask a member of staff for assistance, \mathbb{R} .

F8 Arena (4) (A) F8 Avenue Road (4) (A)

C4 Baker Street (Jubilee line only) You can change between Southbound Metropolitan Platform 3 and Metropolitan Terminus Platform 4 R. You can change between Terminus Metropolitan Platform I and Metropolitan Northbound Platform 2 R and from both of these platforms there is a step free interchange route to Eastbound H&C line trains. You can change between the Bakerloo line southbound ${f R}$ and the Jubilee line southbound \mathbf{A} . You can also change between the Bakerloo line northbound R and the Jubilee line northbound A. There is no Help Point on the southbound Bakerloo line. Please notify a member of staff at your origin station i you would like to interchange at Baker Street.

D6 Bank (WC Central, Northern, Waterloo and DLR lines) 🗗 Northern line 🗛 DLR 📵 , lifts to both the Northern line and DLR platforms are in the ticket hall on the corner of Cannon Street/ Nicholas Lane. A further lift to the DLR is located on King William Street. Lift from street to ticket hall only available on request - press button to alert staff. Step-free route available to the Waterloo & City line on Mondays - Fridays, via the entrance on Walbrook. Step-free exit at Waterloo is via the National Rail lift (usually available Monday to Saturday 0430 - 0105, Sunday 0530 - 0105). Please check before you travel. R

C6 Barbican Step-free access to Circle, H&C and Metropolitan lines westbound (A) requires a 140m journey via street to Farringdon's Long Lane entrance. You can change between the Circle, H&C and Metropolitan lines westbound (A) and Elizabeth line services from Farringdon station A. Note, this step-free route is available when the Elizabeth line is open Mon-Sat 0645-2300.

London Overground R. District and Hammersmith & City lines (A).

C9 Barking Riverside 🛳 WC 🛕

B8 Barkingside P(2) R You can only enter and exit the eastbound platform. Grid
D3 Barons Court You can change between the District line westbound (A) step 247mm/gap 77mm) and the Piccadilly line westbound (Astep 88mm/ gap 23mm). You can change between the District line eastbound (A) step 273mm/gap 10mm) and the Piccadilly line eastbound (A) step 156mm/

E4 Battersea Power Station WC M 👄

E8 Beckenham Hill R Step-free platform interchange requires a 400m+ journey via street.

E9 Beckenham Junction (♣) ♦ (88) ≥ wc (A) E9 Beckenham Road 44 A E9 Beckton 🛕

D9 Beckton Park 🗹 🗛 F5 Beddington Lane 44 A F5 Belgrave Walk 44 A

D6 Bermondsey 🛈 🕥 For level access leaving the train at Green Park or Wembley Park, please travel in the correct

E8 Birkbeck 🕮 🌬 💫 D5 Blackfriars WC 🛈 🖨 🛳 Thameslink A. Circle and District lines M.

F8 Blackhorse Lane 🚇 🕬 🛕 B7 Blackhorse Road (London Overground only) London Overground R.

D8 Blackwall 🗓 🛕 C4 Bond Street 4 dail Central line \mathbb{R} . Jubilee line \mathbb{M} . Elizabeth line A.

E6 Borough (♣4ॐ) If You can only enter and exit the northbound platform \mathbf{M} . If you are travelling south to Borough get of the train at Clapham North (A) and take a northbound train (A) to Borough.

C7 Bow Church 🗹 🛕 B4 Brent Cross West R wc 🛅 A9 Brentwood (Platforms I-3) P(17) wc R

C8 Bromley-by-Bow 🗗 🔣

B6 Caledonian Road & Barnsbury 🛈 R

You can change between the northbound

platform towards High Barnet (A) and the

northbound platform towards Edgware \mathbf{A} .

D7 Canada Water (bus station) Jubilee line (M).

Wembley Park, please travel in the correct

carriage. London Overground A.

Elizabeth line A. DLR B.

the correct carriage.

D7 Canary Wharf 🛈 ⇔ wc Jubilee line 🕥.

For level access leaving the train at Green Park or

A8 Buckhurst Hill P R

B5 Camden Road 🛈 R

B5 Camden Town 4 6 A

You can only enter and exit using the Warley Hill entrance. F5 Brixton 🚇 🔞 🖟 🗎 🕥 E7 Brockley (A)

Step-free platform interchange requires a 50m journey via street.

E9 Bromley South WC 🗹 R

CI Burnham R wc A7 Bush Hill Park P(2) wc R journey via street. Use the St Mark's Road entrance for southbound platform.

Use the Queen Anne's Place entrance for northbound platform. B6 Caledonian Road (♣4ॐ३¼) 🖟 🛕

D2 Ealing Broadway (→ WC (National Rail R) step 190-257mm/gap 23-73mm) and

the Central line \mathbb{R} . Elizabeth line \mathbb{R} . D2 Ealing Common You can change between the District line the Piccadilly line eastbound \mathbb{R} . You can R and the Piccadilly line westbound R.

D3 Earl's Court 4 wc District line 1 Piccadilly line (A)

200m walk between Jubilee line and DLR via street. For level access leaving the train at F7 East Croydon ₫ wc ≥ Green Park or Wembley Park, please travel in C8 East Ham 🕮 🔞 🕅

D8 Canning Town 🗿 🖯 WC(bus station) Jubilee line M. DLR A. For level access leaving the train at Green Park or Wembley Park, please travel in the correct carriage.

D6 Cannon Street 🕅 You can only enter and exit the westbound platform R.

B6 Canonbury 🗹 Trains to Richmond, Clapham Junction (via Willesden Junction) and Stratford R. Trains to Highbury & Islington, New Cross, Clapham Junction (via Canada Water), Crystal Palace and West Croydon (4) A3 Carpenders Park R

F4 Carshalton R wc F7 Catford $\rightleftharpoons \mathbb{R}$ F7 Centrale 4 A

B9 Chadwell Heath 🗹 wc R Al Chalfont & Latimer (♣(ॐi) P(5) ≥ R Step-free platform interchange requires a 360m journey via street. Use the Station Approach entrance for northbound platform Use the Bedford Avenue entrance for

southbound platform. E9 Charlton @ wc R Al Chesham P(4) R

A7 Cheshunt P(5) wc R Step-free platform interchange requires a 70m journey via street. A7 Chingford P(3) wc R

> Al Chorleywood 4 (id) P (6) R F7 Church Street (4) C5 City Thameslink @ wc A E4 Clapham Junction ⊕ ***** wc

London Overground **R**. A6 Cockfosters ⊕ P(I2) 🖨 R F8 Coombe Lane 4 6 A F6 Coulsdon South M wc R

B4 Cricklewood You can only enter and exit the southbound platform \mathbb{R} . E7 Crofton Park R

Step-free platform interchange requires a 400m+ journey via street. E7 Crossharbour 🗗 (small) 🗛

F7 Crystal Palace (1) → WC London Overground R. D9 Custom House for ExCeL (A (Elizabeth line **WC** only)

E7 Cutty Sark for Maritime Greenwich 🚹 🚔 🥧 🔼

D9 Cyprus 🛈 🗛 B9 Dagenham Heathway M C7 Dalston Junction @ wc 🛕 E9 Dartford 🛈 wc R

A8 Debden 🛈 🏻 (5) 🖨 🤁 F6 Denmark Hill ∰ **₹** wc **R** E7 Deptford R

E7 Deptford Bridge 🛈 🗛 C7 Devons Road (small) (A F3 Dundonald Road (4) (A)

You can change between the District line (M

eastbound (A) step 283mm/gap 60mm) and change between the District line westbound

A (London Trams), R (Thameslink).

D8 East India 🛈 🛕 A4 Edgware 🕮(🍇 🗗 🖨 🕥 C4 Edgware Road Circle, District and Hammersmith & City lines M. You can change between the

Edgware Road (continued) Circle line towards Liverpool Street, the Hammersmith & City line eastbound (both **B** step 7.5mm/gap 145mm) and the District line (A) step 157mm/gap 23mm). You can change between the Circle and H&C lines towards Hammersmith (B) step 17.5mm/gap II7.5mm) and the District line (A step 157mm/gap 23mm). If travelling

towards Liverpool Street from High Street Kensington, you must change to the District line at Paddington in order to arrive at the right platform at Edgware Road. A7 Edmonton Green 🗹 R E5 Elephant & Castle 4 in in You can only enter and exit the southbound

Northern line platform **A**. F8 Elmers End (108) ≥ wc A B9 Elm Park 🖨 WC 🕥 A4 Elstree & Borehamwood R wc 🗿

entrance for platform 2.

E7 Elverson Road 🛕 B9 Emerson Park R A7 Enfield Town WC R A8 Epping P(6) wc R Step-free platform interchange requires a

450m journey via street. Use the Hillcrest Way Harrow-on-the-Hill ₹ Interchange entrance for platform I. Use the Station Road running in the same direction. \mathbf{M} .

platform 2. If you arrive at platform I, use Help Point to ask staff to open exit if necessary. C5 Euston (Victoria and Northern line Bank branch only) $\rightleftharpoons \stackrel{\frown}{=} WC$ (National Rail) London Overground **R**. You can change between the Victoria line southbound (A) and the Northern line southbound via London Bridge A. You can change between the Victoria line northbound (A) and the Northern

When travelling to Epping, ask staff at your

starting station if your train can arrive at

line northbound \mathbf{A} . C5 Euston Square (4) If You can only enter and exit the westbound H&C, Circle and Metropolitan lines platform M.

C5 Farringdon 🕁 WC London Underground \mathbb{R} . Elizabeth line and Thameslink A. F9 Fieldway 4 data 🗚

A5 Finchley Central 🚇 🍪 🖟 🖸 (6) wc 🕅 **B4** Finchley Road Jubilee line **R**. You can change between the Metropolitan line southbound **R** and the Jubilee line southbound R. You can change between th Metropolitan line northbound (C) step

5mm/gap 199mm) and the Jubilee line northbound \mathbb{R} . B6 Finsbury Park (♣) ♣ 🖟 🛬

(wc Thameslink). Piccadilly line 🗛 Victoria line M. Thameslink R B8 Forest Gate 🗃 wc ℝ E7 Forest Hill $\widehat{\mathbb{H}}$ $\mathbb{P}(I) \rightleftharpoons \mathbb{R}$ Use the Devonshire Road entrance for both platforms. E3 Fulham Broadway 🛈 R

D9 Gallions Reach 🗿 🛕 F7 George Street 4 A You can only enter and exit using the

A9 Gidea Park 🗓 R wc Crossways entrance. B4 Golders Green If wc R

B9 Goodmayes I wc R B5 Gospel Oak @ wc R F8 Gravel Hill 4 id A D4 Green Park 🕮 🕬 🖟 Piccadilly line 🗛

CI Greenford $\widehat{\mathbb{I}} \rightleftharpoons WC$ Central line \mathbb{R} . E7 Greenwich R wc 🗓 🏿 (I) 🔞 D2 Gunnersbury You can change between the District line $\mathbb R$ and London Overground services \mathbb{R} .

Jubilee and Victoria lines only M.

F5 Hackbridge R wc B7 Hackney Central @ R

B8 Hackney Wick 🗹 wc R

C7 Haggerston 🛈 wc 🗛 A8 Hainault 🗓 🏿 (4) 🕏 D3 Hammersmith (♣ 🌣 🛱 Circle line (A). Hammersmith & City line M. District and Piccadilly lines M. Step-free interchange between the Hammersmith & City or Circle lines and the District or Piccadilly lines requires a 520m journey via street and lifts.

35 Hampstead Heath 🗹 R Hanwell 🗹 (small) wc R You can only enter and exit using the Station Approach Road entrance. A9 Harold Wood 🗿 🏿 (2) wc 🕄

B6 Harringay Green Lanes R Step-free platform interchange requires a 30m journey via street. F8 Harrington Road (4) A3 Harrow & Wealdstone ⊕ P(5) ≥ Bakerloo line and London Overground \mathbb{R} .

Step-free access not available between 01:00 and 05:15. between fast, semi-fast and 'all stations' trains

A3 Hatch End P(2) R You can only enter and exit the northbound platform. F4 Haydons Road R Step-free towards central London only.

CI Hayes & Harlington R WC A3 Headstone Lane R You can only enter and exit the northbound platform using the Headstone Lane side entrance.

Heathrow Terminals 2 & 3 🕮 🕬 For level access towards central London on the Piccadilly line, board the fifth carriage, furthest from the lifts. Elizabeth line trains will run to Shenfield and Abbey Wood via Central London. Customers wishing to travel on the Shenfield branch should change at Whitechapel. Please speak to a member of staff to board the train and check

before you travel. Heathrow Terminal 4 (idak)
(idak) Elizabeth line trains will run to Shenfield and Abbey Wood via Central London. Customers wishing to travel on the Shenfield branch should change at Whitechapel. Please speak to before you travel.

El Heathrow Terminal 5 🗹 🖨 🛧 wc Piccadilly line R (B) step 22mm/gap 94mm) For level access leaving the train in central London, board the fifth carriage towards the back of the train. Elizabeth line trains will run to Shenfield and Abbey Wood via Central London. Customers wishing to travel on the Shenfield branch should change at Whitechapel. Please speak to

a member of staff to board the train and check before you travel. **B4** Hendon R Step-free southbound only.

B4 Hendon Central (♣(ॐ) i WC M F5 Herne Hill R 🛈 wc D7 Heron Quays 🛈 🛕 A5 High Barnet P(5) WC A

D3 High Street Kensington You can change between the District and Circle lines westbound (A) step |57mm/ gap 0mm) and the District and Circle lines eastbound (A) step I57-I67mm/gap 0mm). A7 Highams Park P(2) R Step-free platform interchange requires a 350m journey via street.

Use the Wilton Place entrance for northbound

Highams Park (continued) platform. Use the Station Approach entrance for southbound platform.

B6 Highbury & Islington ₫ **₹** London Overground R. You can change between the Victoria line northbound and northbound National Rail services. You can change between the Victoria line southbound A and southbound National Rail services. Al Hillingdon 🗓 🍳 (6) wc R

B7 Homerton R

B8 Ilford R

E7 Honor Oak Park 🛈 R El Hounslow East 🗓 🏿 (2) wc 🤻 El Hounslow West 4 in P(10) A Entrance/exit via stairlift for manual wheelchair users only. The maximum operating weight of the stairlift is 225kg.

C7 Hoxton 🛈 WC 🗛 Al Ickenham R D8 IFS Cloud Greenwich Peninsula 👄 🛕 🚡 D9 IFS Cloud Royal Docks 🛕 👍

E4 Imperial Wharf 🛈 👄 R E7 Island Gardens 🗿 B

Cl Iver 🛈 R wc E5 Kennington 4 () You can change between the northbound platform via Charing Cross A and the northbound platform via Bank (A). You can change between southbound platform via Charing Cross A and the southbound platform via Bank (A).

33 Kensal Rise 🛈 R Step-free platform interchange requires a 200m journey via street. Use the Station **wc** Terrace entrance for westbound platform. Use the Chamberlayne Road entrance for eastbound platform.

D3 Kensington (Olympia) ≥ wc R Step-free interchange between the District line or London Overground northbound and London Overground southbound requires a 600m journey via street. Use the Olympia Way entrance for District line or London Overground northbound platforms. Use the Russell Road entrance for London

Overground southbound platform. **E2 Kew Gardens WC** District line eastbound **A**. District line westbound R. London Overground R.Step-free platform interchange requires a 600m journey via street. Use the North End entrance for the westbound the eastbound platform.

B4 Kilburn 🛈 wc ℝ C5 King's Cross & St Pancras International (In the state of Metropolitan, Northern and Victoria lines \mathbf{M} . The platforms used by Eurostar, East Midlands Railway and South Eastern Trains (high speed) require boarding ramps. If the National Rail lift is unavailable, other lift routes are available. Ask a member of staff for assistance. B3 Kingsbury (♣\&a\) (a) WC (M)

B8 Newbury Park ⊕ P(6) 🖨 R E4 Nine Elms WC M E9 King George V 🗗 🗛 D8 North Greenwich 🗓 🍳 (19) 🖨 🗎 🛳 🚺 F9 King Henry's Drive 4 A **WC**(bus station) **M**. For level access leaving the train at Green Park or Wembley Park, please C7 Langdon Park 🗹 🗛 travel in the correct carriage. **B3** Northwick Park You can change between

CI Langley (small) R P(2) WC F8 Lebanon Road 🕮 🕬 🛕 E7 Lewisham 🖟 ≥ 🖟 WC(National Rail) 🛕 D7 Limehouse (disconditional) → B You can change between westbound National

Rail services and eastbound DLR services.

Elizabeth line: The majority of Elizabeth line

C6 Liverpool Street (Circle, H&C and

services between Reading, Heathrow,

services will not call at Whitechapel. Please check before you travel. (A). London Overground (R). H&C, Circle and Metropolitan lines eastbound only (A). F8 Lloyd Park 4 dail A D6 London Bridge (♣) WC (♣) ₹ ♠ 🗎 🛳 (National Rail) A, Northern line A. Step free interchange between the Northern and Jubilee lines requires a 410m journey via stree and lifts. Jubilee line \mathbf{M} : for level access

leaving the train at Green Park or Wembley

Park, please travel in the correct carriage.

Liverpool Street (continued)

Shenfield and Abbey Wood are now

connected via Central London. Some early,

late and weekend services will depart and

terminate at National Rail Platforms. These

D9 London City Airport 🗓 🛧 🛕 CI Maidenhead ₹ R wo B8 Manor Park m wc R B8 Maryland 🛈 wc ℝ

E8 Maze Hill R wc F4 Merton Park (4)

C7 Mile End (District and Hammersmith & City lines) You can change between the Central line eastbound **R**, the District line eastbound **A** and the Hammersmith & City line eastbound A. You can change between the Central line westbound \mathbb{R} , the District line westbound \mathbb{R} and the Hammersmith & City line westbound A5 Mill Hill East **P**(2) R

F5 Mitcham (4) A F5 Mitcham Eastfields R wc F5 Mitcham Junction WC ₹ [2](18)

A (London Trams), R (Thameslink). D6 Monument You can change between the Circle line eastbound (A step 183mm/gap 77mm) and the District line eastbound (B) step157mm/ gap II3mm). You can change between the Circle line westbound (B) step 183mm/

gap 147mm) and the District line westbound (C) step |50mm/gap 203mm). **C6** Moorgate Circle and H&C lines (A). Metropolitan line only (M). Northern and Overground lines (R). Interchange to Liverpool Street for Elizabeth line services. Elizabeth line services towards Shenfield depart from Liverpool Street National Rail platforms 15-17. (R). Elizabeth line services towards Paddington (A) and Woolwich (A). Note this step-free route is available when the

Elizabeth line is open Mon-Sat 0645-2300.

F4 Morden 🕮 🔞 🚹 🕥

E7 Mudchute A

F4 Morden Road 4 6 1

F9 New Addington 4 A

E7 New Cross Gate ⓓ **≥** ℝ

E7 New Cross ≥ WC R (London Overground)

the northbound platform (B) step 28mm

/gap I63mm) and the southbound platform

(B) step 29mm/gap 90mm) – use this to

A8 Roding Valley WC R

Approach & Cherry Tree entrance for westbound platform. Use the Station Way entrance for eastbound platform. A9 Romford wc **₹** D9 Royal Albert 🛈 🛕

D8 Royal Victoria 🛈 🛛 🛕 Al Ruislip P(4) You can only enter and exit the eastbound platform for the Metropolitan line (B) step I27mm/gap II3mm) and the Piccadilly line (B) step 200mm/gap II0mm) R.

London Overground R. Use the ticket hall

entrance for both platforms.

F9 St Mary Cray R P F8 Sandilands 4 dail (A) B9 Seven Kings m wc R D7 Shadwell DLR (A) change between trains towards West Harrow A9 Shenfield m wc R and Pinner. At peak times you may need to C3 Shepherd's Bush ₹ (London Overground only)

change at Harrow-on-the-Hill for trains towards Amersham/Chesham. F7 Norwood Junction $\mathbb{P}(3) \rightleftharpoons WC$ You can only enter and exit the northbound platform using the Station Road entrance.

C7 Shoreditch High Street 🛈 WC 🛕 E9 Slade Green R

CI Slough **₹** R wo D2 South Acton R Step-free platform interchange requires a I300m journey via street. Use the Kingswood Terrace entrance for westbound platform Use the Palmerston Road entrance for eastbound platform.

For level access leaving the train at Wembley

the correct carriage.

C8 Star Lane 🛈 嵀 🖯 wc 🛕

Victoria line northbound A

travel in the correct carriage.

C8 Stratford High Street ⊕ 🗄 wc 🛕

Jubilee line M. DLR A.

London Overground R

E5 Stockwell 46.4

Park, Kingsbury or Green Park, please travel in

Station entry and exit requires a II0m journey

via station car park, including steep ramps.

You can change between the Northern line

southbound A. You can change between

the Northern line northbound A and the

Elizabeth line R. For level access leaving the

train at Green Park or Wembley Park, please

eastbound platform. Use the Orchard Gate

southbound (A) and the Victoria line

B8 Stratford $\widehat{\mathbb{H}} \rightleftharpoons \widehat{\mathbb{H}}$ WC Central line \mathbb{R} .

D4 South Kensington

You can change between the westbound District (Towards Edgware Road only). Circle and line \mathbb{R} and the Circle line \mathbb{A} . H&C lines to/from Hammersmith (B) step D7 South Quay (f) (small) (A) 50mm/gap 180mm). Bakerloo line: B7 South Tottenham 🛈 R Northbound (A) and Southbound (R). Elizabeth line \triangle . The majority of A8 South Woodford P(4) 🛱 R Elizabeth line services between Reading Step-free platform interchange requires a I25m Heathrow, Shenfield and Abbey Wood are journey via street. Use the George Lane (West) now connected via Central London. Some entrance for westbound platform. early, late and weekend services will depart Use the Station Passage (East) entrance for and terminate at National Rail Platforms. eastbound platform. Please check before you travel. Circle and DI Southall R wc

E3 Southfields 🗹 🖨 🕥 however we recommend taking E5 Southwark 🗹 M Hammersmith & City line or Elizabeth line For level access leaving the train at Green services to travel eastbound from Paddington. Park, please travel in the correct carriage. F7 Penge West P(2) WC A3 Stanmore P(6) wc M You can only enter and exit the northbound

platform R. F9 Petts Wood wc 🗹 R F4 Phipps Bridge 44 A A2 Pinner 🚇 🍪 🖟 wc 🕥

District lines towards Edgware Road (A),

E9 Plumstead 🛈 R D9 Pontoon Dock 🛈 🗛 D7 Poplar (small) B

A6 Oakwood (4) (6) (A)

C4 Oxford Circus (Victoria line only)

southbound R and the Victoria line

You can change between the Bakerloo line

southbound A. You can change between the

Bakerloo line northbound R and the Victoria

F9 Orpington R wc 🛈

line northbound \mathbf{A} .

C4 Paddington WC (National Rail)

DI Osterley R wo

D9 Prince Regent 🛈 🗛 C8 Pudding Mill Lane 🗿 🗛 F6 Purley R wc 🗓

E8 Ravensbourne R Step-free southbound only. B2 Rayners Lane P(6) You can change between the Metropolitan line eastbound and the Piccadilly line eastbound **R**. You can change between the Metropolitan line westbound and the

B8 Stratford International (m) ≥ □ A F5 Streatham wc 🗹 R Piccadilly line westbound R. B2 Sudbury Hill WC R BI Reading **₹** R wc B2 Sudbury Town P(3) R F6 Reeves Corner (4) (A) Eastbound platform (B) step 164mm, gap 107mm), westbound platform (B) step District line A. London Overground R II7mm/gap I08m). Step-free platform Al Rickmansworth $\rightleftharpoons P(12)$ R interchange requires a 150m journey via street. You can only enter and exit the southbound Use the Station Approach entrance for

entrance for westbound platform. Step-free platform interchange requires a F4 Sutton R wc 🗓 520m journey via street. Use the Station F9 Swanley R wc 🛈 E7 Sydenham **₹** R Step-free platform interchange requires a 350m journey via street. Use the Peak Hill Gardens entrance for

> CI Taplow (1) R P(I) wc F5 Therapia Lane 4 A A8 Theydon Bois P(3) R You can only enter and exit the eastbound

entrance for southbound platform.

C5 Tottenham Court Road (Northern line and Elizabeth line only) $\stackrel{\bullet}{\mathbb{L}}$ WC Central line \mathbb{R} . Northern line M. Elizabeth line A.

northbound platform. Use the Station Approach

B7 Tottenham Hale (♣) 🏚 幸 🖨 🕥 D6 Tower Hill 🛈 👄 ℝ You can change between the Circle line westbound and the District line westbound. You can change between the Circle line eastbound and the District line eastbound.

D6 Tower Gateway (f) (small) (A)

D2 Turnham Green WC You can change between the District line westbound (A) step240mm/gap 23mm) and the Piccadilly line westbound (B) step 176mm/ gap I76mm). You can change between the District line eastbound (A) step I53mm/ gap I7mm) and the Piccadilly line eastbound (B) step I42mm/gap 98mm). Served by Piccadilly line trains until 0650 Monday to Saturday, 0745 Sunday and after 2230 every evening.

BI Twyford **₹** wc R B9 Upminster $\widehat{\mathbb{P}}$ (9) \rightleftharpoons WC District line \triangle C9 Upney M

B6 Upper Holloway R Step-free platform interchange requires a 40m journey via street. Al Uxbridge R

E4 Vauxhall 4 táil 🛈 👄 🕜 D4 Victoria (Victoria line only) ₩ wc Victoria line $oldsymbol{\mathsf{M}}$. Circle and District lines $oldsymbol{\mathsf{R}}$ F6 Waddon Marsh (4) (A)

B7 Walthamstow Central (8) London Overground R. Step-free platform interchange requires a 200m journey via street. Use the Station Approach entrance for southbound platform. Use the Selborne Road entrance for northbound platform.

B7 Walthamstow Queen's Road R F6 Wandle Park 4 idah A

Jubilee line M. For level access leaving the train at Green Park or Wembley Park, please travel in the correct carriage. A3 Watford Junction $\boxed{1}$ $\boxed{1}$ (10) \rightleftharpoons wc London Overground R F7 Wellesley Road 4 idah A

Bakerloo line R. London Overground northbound R, southbound B step 325mm/gap 9lmm). The maximum operating weight of the stairlift is 225kg. B3 Wembley Park (4) (6) WC (A) For level access leaving the train at Wembley Park, please travel in the correct carriage.

For level access travelling from Green Park continue to Kingsbury and ask a member of staff for assistance. D3 West Brompton ₫ **₹** District line eastbound A. District line westbound **B** (step I0-38mm/

gap II5-II8mm). London Overground R. F7 West Croydon ₹ 4 (London Trams only) London Overground R. London Trams A. You can only enter and exit the London Overground northbound platform using the London Road car park entrance. CI West Drayton @ wc R

platform, only unlocked during AM peak hours

Jubilee, District and H&C lines M.

B4 West Hampstead (London Overground) 🗓 R

Not served by trains from Bank to Lewisham.

B4 West Hampstead Thameslink R wc

A5 West Finchley M.

the gate if necessary.

D7 West India Quay (f) (small) (A

D2 West Ealing (small) WC R For information on booking Step-free platform interchange requires a 350m journey via street. Use the Nether Street entrance for northbound platform. Use the Wentworth Street entrance for southbound

and locked with a RADAR lock at other times. member of staff who will be happy Call 0845 330 9880 or use Help Point on the southbound platform to ask staff to unlock to help you. C8 West Ham 🛈 🗪 🛕

D8 West Silvertown 🗓 🛕 E8 Westcombe Park R wo

D7 Westferry (small) 👄 🛕 D5 Westminster 🛈 👄 Jubilee line M. Circle and District lines R 7 Whitechapel (District and H&C lines M). (London Overground Northbound platform $oldsymbol{\mathbb{A}}$. Southbound platform $oldsymbol{\mathbb{R}}$; ramp available level access but horizontal gap wider than 75mm). (Elizabeth line 🗛). wc

B3 Willesden Junction 🖆 R 3 Wimbledon 🛈 🛭 (2) 🛬 🖨 🖡 WC(National Rail), | 単いは (District line and London Trams), District line A.

A7 White Hart Lane 🛈 R

London Trams (A), (R) (Thameslink). 3 Wimbledon Park R

D3 Wood Lane w WC Circle and H&C lines (B) step I5mm/gap 95mm). A8 Woodford P(10) R Step-free platform interchange requires a I30m journey via street Use The Broadway entrance for eastbound platform. Use the Snakes Lane/Madeira Grove entrance for westbound platform, only unlocked until 21:00. Use intercom to ask staff to unlock gate if necessary.

Park entrance for southbound platform.

F8 Woodside 4 A A5 Woodside Park (4) (5) (M) Step-free platform interchange requires a 600m journey via street. Use the Woodside

Use Holden Road entrance for northbound platform. E9 Woolwich (A) E9 Woolwich Arsenal WC ≥ □ ←

> Further information There is lots of accessibility

information on our website

A (DLR), R (Thameslink).

visit tfl.gov.uk/accessibility Transport for London also produce a number of accessibility guides

and maps. For copies call **0343 222 1234*** or visit tfl.gov.uk/accessguides

 For information on blue badge parking visit tfl.gov.uk/ transport-accessibility /blue-badges-and-driving

taxis and minicabs visit tfl.gov.uk/taxis-and-minicabs If you need assistance please ask a Transport for London

Step-free Tube guide including DLR, Elizabeth line, London Overground, London Trams London Cable Car, River and Thameslink services

Showing stations step-free between the

street and platform, plus the step and



Updates to this map - April 2024, Version B

We have added new information about mini ramps available at 47 London Underground stations.

Correct at time of publishing, April 2024

Share your feedback about this map by emailing: mapfeedback@tfl.gov.uk

Rlan your journey Download the TfL Go app



*Network charges may apply. See tfl.gov.uk/terms for details.

Online maps are strictly for personal use only. To license the Tube map for commercial use please visit tfl.gov.uk/maplicensing