SILVERTOWN TUNNEL

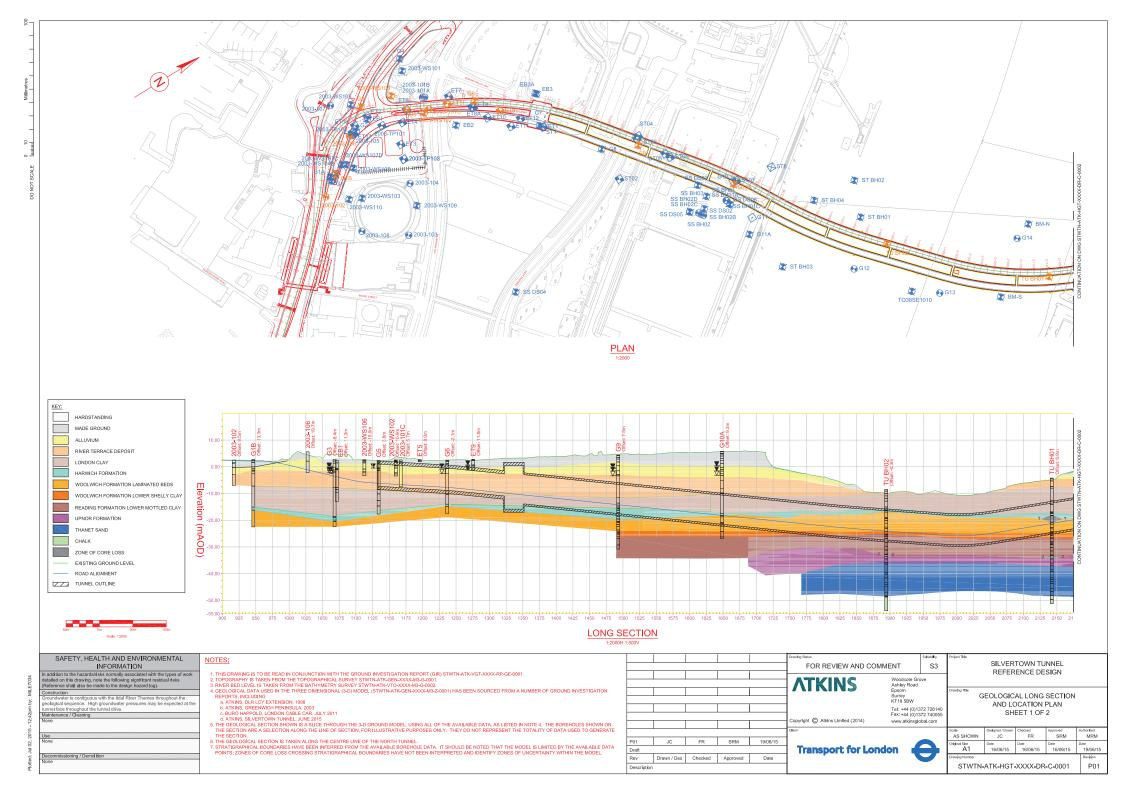
Preliminary Environmental Information Report: Appendix 12.A Ground Investigation Borehole Plan

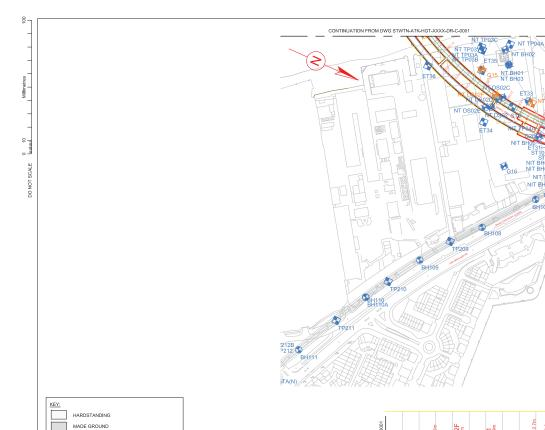


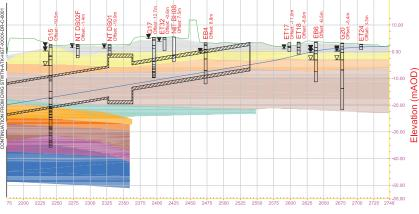
MAYOR OF LONDON

Appendix 12.A: Ground Investigation Borehole Plan

THIS PAGE IS LEFT INTENTIONALLY BLANK







PLAN

NIT TP

G25A G25

NITE

BH101 17

P20

BH102A

G26

ET19

NS DW Ø B 8 NS BH02

NS BHO ø NS DS0

-ET14A



ALLUVIUM

 \sim

 \sim

Construction

LONDON CLAY

RIVER TERRACE DEPOSIT

HARWICH FORMATION WOOLWICH FORMATION LAMINATED BEDS

UPNOR FORMATION

ZONE OF CORE LOSS

EXISTING GROUND LEVEL ROAD ALIGNMENT TUNNEL OUTLINE

THANET SAND CHALK

WOOLWICH FORMATION LOWER SHELLY CLAY READING FORMATION LOWER MOTTLED CLAY

