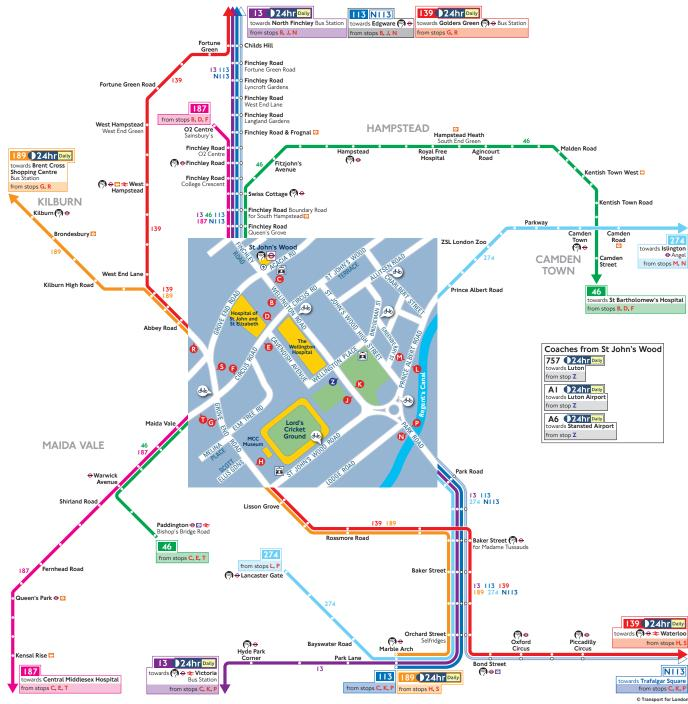
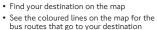
Buses from St John's Wood



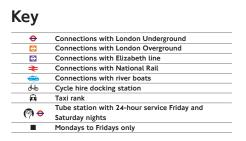
How to use this map



• Check the map (at the end of each coloured line) for the bus stops to catch your bus from

• Use the central map to find the nearest bus stop for your route

• Look for the bus stop letters at the top of the stop (see example for stop A to the right)



A

θ

1 2 3

Ways to pay Use contactless (card or device). It's the same fare as Use contactiess leafe of occure, i.e. a set of occure, i.e. a Download the free TfL app to top up or buy a ticket anytime, anywhere, or visit tfl.gov.uk/oyster. Alternatively, find your nearest Oyster Ticket Stop at tfl.gov.uk/ticketstopfinder or visit your nearest TfL station The Hopper fare offers you unlimited pay as you go Bus and Tram journeys within one hour. Always use the same card or device to touch in If you fail to show on demand a ticket, validated smartcard or other travel authority valid for the whole of your

journey you may be liable for a penalty fare or prosecuted.

Information correct from 17 February 2024