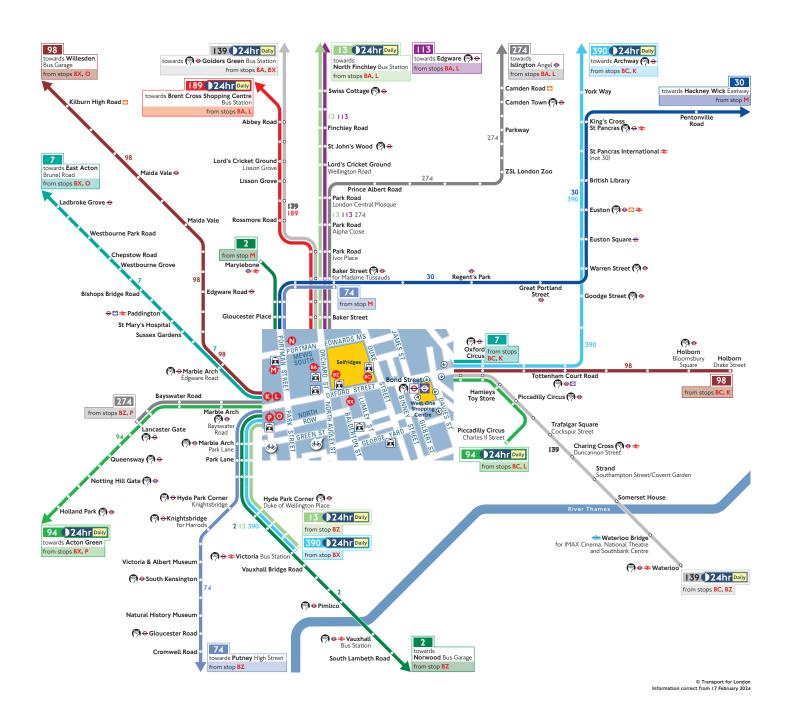

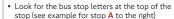
## **Buses from Bond Street Station**



## How to use this map

- Find your destination on the map
- See the coloured lines on the map for the bus routes that go to your destination
- Check the map (at the end of each coloured line) for the bus stops to catch your bus from







## Key

0	Connections with London Underground
0	Connections with London Overground
0	Connections with Elizabeth line
₹	Connections with National Rail
	Connections with river boats
<i>₫</i> ₩6	Cycle hire docking station
- A	Taxi rank
<b>⊚⇔</b> ⊡	Tube/London Overground station with 24-hour
	service Friday and Saturday nights

## Ways to pay



Use contactless (card or device). It's the same fare as Oyster pay as you go and you don't need to top up



Download the free TfL app to top up or buy a ticket anytime, anywhere, or visit tfl.gov.uk/oyster. anytime, anywhere, or visit the overall of the state of t tfl.gov.uk/ticketstopfinder or visit your nearest TfL station

> The Hopper fare offers you unlimited pay as you go Bus and Tram journeys within one hour. Always use the same card or device to touch in

If you fail to show on demand a ticket, validated smartcard or other travel authority valid for the whole of your journey you may be liable for a penalty fare or prosecuted