

Healthy Streets
– summary of 4
schemes (RTF tracker,
Mini Hollands, 20mph,
Cycle Grid)

TfL number: 15071 FT number: 1846

Future thinking





# Contents

Background and methodology	3
Healthy street indicators - summary	8
Key driver analysis	12



# Background

This report looks at a cross section of street types across London

- London's streets are used by millions of people each year, and they need to provide healthy
  and enjoyable places to spend time and travel. To monitor and assess the 'liveability' of
  London's streets, a programme of quantitative monitoring is in place
- This research is focused on the street types identified by the Roads Task Force (RTF) under the term 'street type families'. It will include locations which have /will have interventions as well as those without planned changes to the street environment
- This report is based on data conducted across 4 schemes:
  - RTF tracker
  - Mini Hollands
  - \_\_ 20mph
  - Cycle Grid

# The indicators of a healthy street were assessed by a combination of questions asked of people using the street and assessments made by the interviewer\*

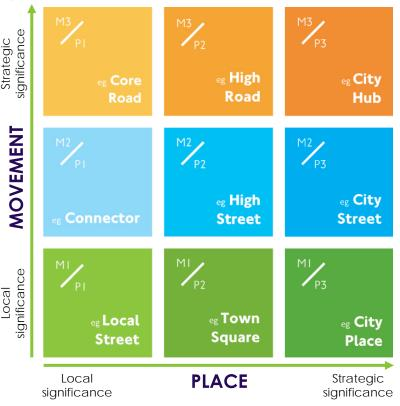
	Health indicator	Method of assessment
	Pedestrians from all walks of life	- Demographic profile of survey sample
	People choose to walk and cycle	Q: How did you travel here today? Q: To what extent do you agree with the statement that 'this street provides a good environment for people to walk in' / 'cycle in'?
	Clean air	Q: How clean do you think the air on this street is today?
Indicators	People feel safe	Q: How intimidated do you feel by the traffic on this street? Q: As a pedestrian on this street, do you feel the level of motor vehicle traffic is about right, too much or too little? Q: How safe from crime and anti-social behaviour do you feel on this street today?
identified by the	Not too noisy	Q: How noisy are you finding this street today?
Health Action plan	Easy to cross	Q: How easy do you think it is to cross this street?
	Shade and shelter	Q: And, how easy do you think it would be for you to find shelter, for example if it was very sunny or raining?
	Places to stop	Q: How easy do you think it would be for you to find somewhere to sit or rest on this street if you needed to?
	Things to see and do	Q: How attractive do you find this street? Q: You said earlier that you are visiting shops / restaurants / another activity on this street. How much will you have spent on this street today?
	People feel relaxed	Q: How enjoyable are you finding being on this street today?
	Overall satisfaction	Q: Overall how satisfied are you with this street today?
Additional indicators	Cleanliness	Q: Overall now satisfied are you with this street today?  Q: How clean and free from litter, dog mess and other rubbish do you find this street today?
identified from customer	Green spaces	Q: How would you rate the trees, plants and green spaces on this street?
research	Pavements	Q: How would you rate the quality of the pavements on this street, thinking about the pavement width, pavement surface and pavement obstructions?

<sup>\*</sup>Traffic estimates and pedestrian counts - see methodology slide for more detail



#### The Roads Task Force have categorised London streets into 9 key types based on their movement and place functions

MOVEMENT is defined as traffic of people and goods accounted for by car traffic, bus occupancy and cyclist, pedestrian and freight volumes



**PLACE** is defined as opportunity to relax, walk for pleasure and interact with functions adjacent to the street

## Methodology

F2f interviews were held across 38 locations in London.

#### Pedestrian interviews

- On street intercept interviews of 5-10 minutes duration with 4,596 people aged 16+ years
- 5 week field period 30 September 1 November 2015
- Interviews were spread across 38 locations in London covering the 9 street types
- Representative sample of people using the street

#### Traffic sheets

 Interviewers recorded their perceptions of levels and speed of traffic averaged across their shift

#### Pedestrian counts

- Periodic pedestrian counts were conducted during each interviewing shift
- 2 counts per shift each lasting 6 minutes
- Profiled by gender and age
- Counts spread across different times of the day

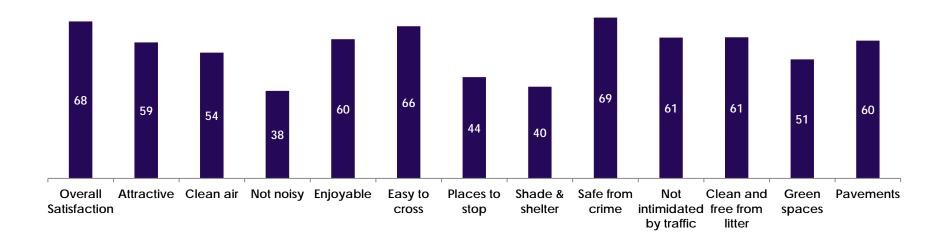
#### Data management

- The data was not weighted
- Please refer to the appendix for a detailed summary on how the data was managed and reasons for not weighting the data

<sup>\*</sup>See appendix for a full list of sites surveyed

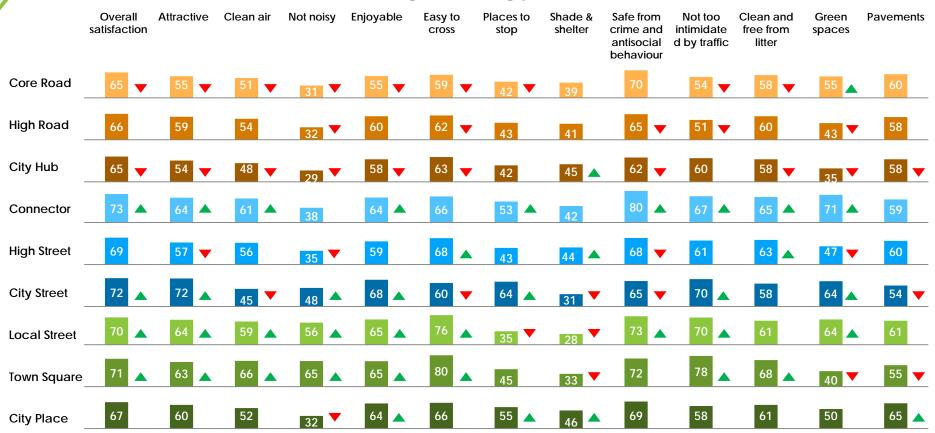
Healthy street indicators - summary

#### Performance for each indicator



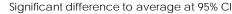


#### Performance for each indicator by street type



Base: Local Street (587), Town Square (214), City Place (237), Connector (473), High Street (871), City Street (117), Core Road (1,014), High Road (467), City Hub (616)





### Overall health by street type

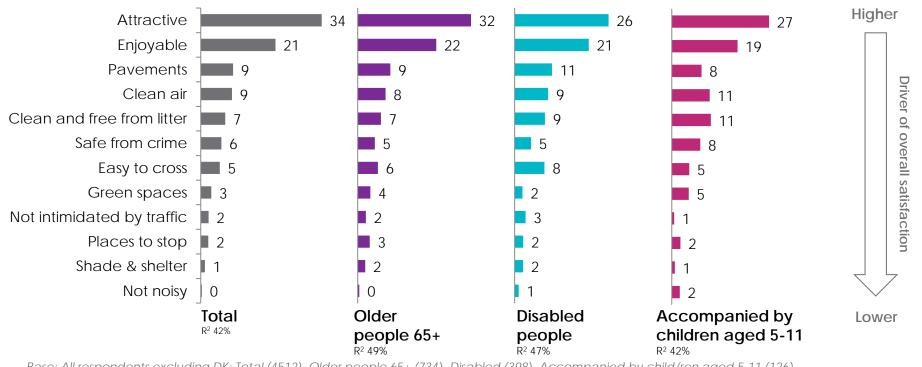


Overall health is an average of all indicators, including overall satisfaction

Base: Local Street (587), Town Square (214), City Place (237), Connector (473), High Street (871), City Street (117), Core Road (1,014), High Road (467), City Hub (616)



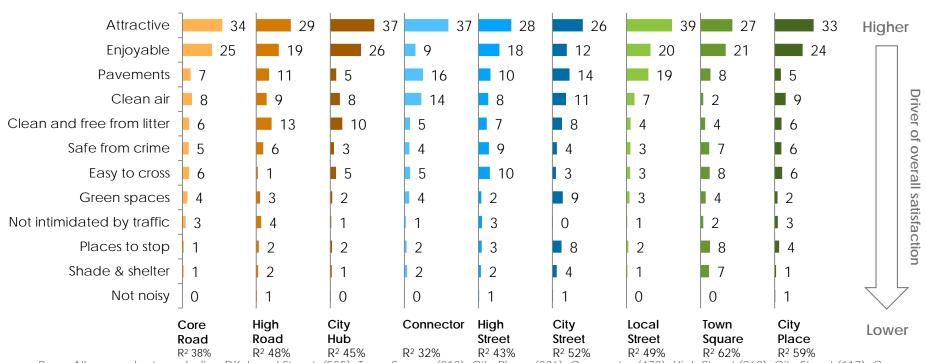
Attractiveness and enjoyment are the main drivers of overall satisfaction with the street environment.



Base: All respondents excluding DK: Total (4512), Older people 65+ (734), Disabled (398), Accompanied by child/ren aged 5-11 (126)



Attractiveness is the main driver of overall satisfaction with the street environment for all street types. With the exception of Connectors and City Streets, enjoyment is the second driver.

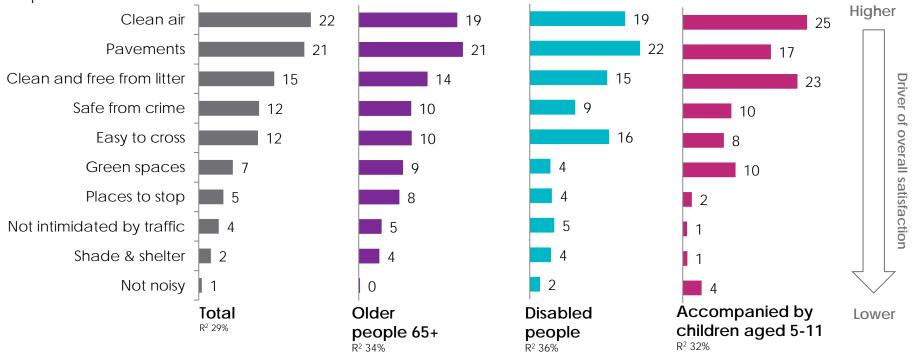


Base: All respondents excluding DK: Local Street (555), Town Square (213), City Place (226), Connector (472), High Street (868), City Street (117), Core

Road (994), High Road (462), City Hub (605)

Total and by demographics - attractiveness and enjoyment removed

When not considering attractiveness and enjoyment, cleanliness and the condition of pavements are most responsible for driving overall satisfaction. Among disabled people ease of crossing the street plays a more important role and for those accompanied by children aged 5-11cleanliness has more relevance, as well as green spaces.



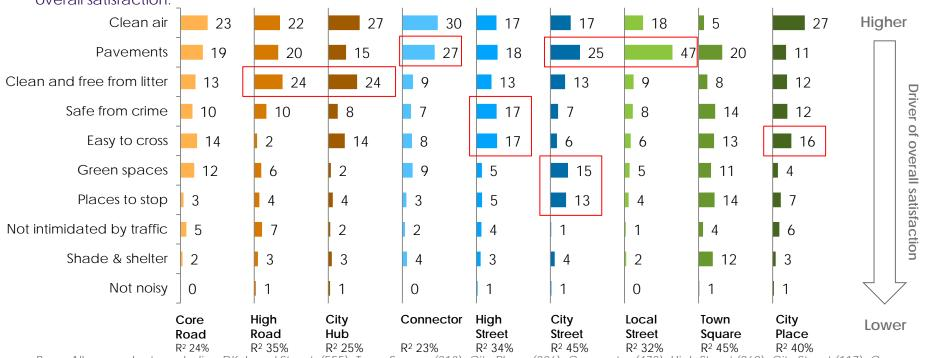
Base: All respondents excluding DK: Total (4512), Older people 65+ (734), Disabled (398), Accompanied by child/ren aged 5-11 (126)





By street type – attractiveness and enjoyment removed

When not considering attractiveness and enjoyment, differences between street types become more apparent. Pavements are particularly important for Connectors, City Streets and Local Streets. Cleanliness is key on High Roads and City Hubs while ease of crossing is more important on High Streets and City Places. On Core Roads and Town Squares a number of factors drive overall satisfaction.



Base: All respondents excluding DK: Local Street (555), Town Square (213), City Place (226), Connector (472), High Street (868), City Street (117), Core

Road (994), High Road (462), City Hub (605)

Appendix 1: List of survey sites

# List of survey sites

Scheme	Borough	Street	Type of street
RTF tracker	CAMDEN	Camden High Street	City Hub
RTF tracker	HARINGEY	A105 High Road	City Hub
Mini	WALTHAM	Walthamstow Town Centre	City Hub
Hollands	FOREST		
20mph	BRIXTON	Brixton High Street (west side)	City Hub
20mph	BRIXTON	Brixton High Street (east side)	City Hub
RTF tracker	HAMMERSMITH & FULHAM	Shepherd's Bush Market	City Place
Cycle Grid	LAMBETH	Baylis Road (B300)	City Place
RTF tracker	SOUTHWARK	Bermondsey Street	City Street
RTF tracker	HAVERING	South End Road	Connector
Mini	KINGSTON	Portsmouth Road	Connector
Hollands			
Mini	KINGSTON	New Malden Fountain	Connector
Hollands		roundabout	
Mini	WALTHAM	Chingford Town Centre	Connector
Hollands	FOREST		
RTF tracker	HACKNEY	A107 Lower Clapton Road	Core Road
RTF tracker	HARROW	Sudbury Village	Core Road
RTF tracker	BROMLEY	A21 Farnborough Way	Core Road
Mini	KINGSTON	Wood Street (A308)	Core Road
Hollands			
Mini	KINGSTON	Wheatfield Way (A307)	Core Road
Hollands		northbound carriageway	0 0
Cycle Grid	LAMBETH	Kennington Road (A23)	Core Road
Cycle Grid	ISLINGTON	Old Street (A5201)	Core Road
RTF tracker	BARNET	A1 Mill Hill Circus	Core Road

Scheme	Borough	Street	Type of street
RTF tracker	WANDSWORTH	Tooting High Street	High Road
RTF tracker	REDBRIDGE	A123 Cranbrook Road	High Road
20mph	LAMBETH	Clapham High Street (south side)	High Road
20mph	LAMBETH	Clapham High Street (north side)	High Road
RTF tracker	ENFIELD	Ponder's End	High Street
RTF tracker	GREENWICH	Eltham High Street	High Street
RTF tracker	CROYDON	A222 Lower Addiscombe Road (High Street)	High Street
Mini Hollands	ENFIELD	Church Street (A110)	High Street
Mini Hollands	ENFIELD	Green Lanes (A105)	High Street
Mini Hollands	ENFIELD	The Broadway (A1010)	High Street
Mini Hollands	ENFIELD	Southbury Road (A110)	High Street
Mini Hollands	WALTHAM FOREST	Leyton Town Centre	Local Street
Mini Hollands	WALTHAM FOREST	Blackhorse Village	Local Street
Cycle Grid	CAMDEN	Judd Street	Local Street
Cycle Grid	LAMBETH	Vauxhall Street	Local Street
Cycle Grid	WESTMINSTER	Enford Street	Local Street
RTF tracker	HACKNEY	Narrow Way (officially called Mare Street)	Town Square
RTF tracker	ISLINGTON	Whitecross Street	Town Square

# Future thinking

### **Main Contacts**

Stephanie Shaarwi, Divisional Head: Experience Stephanie.Shaarwi@futurethinking.com

+44(0) 207 843 9777

#### Or contact us:

+44(0) 3333 208220 | info@futurethinking.com

